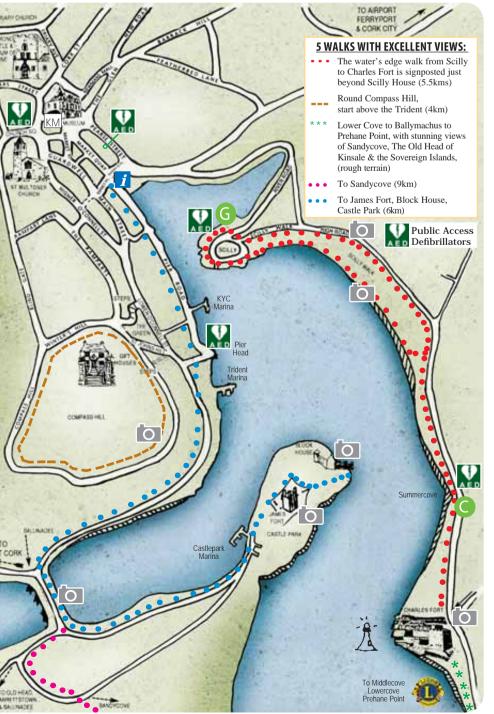
Tours: **UWD**

For a vivid account of the strategic importance of Kinsale and its extraor fortifications, join **Don and Barry's Kinsale Historic Stroll**, departing at 1 daily from the Tourist Office plus May-September 9.15am Monday-Friday, shine! As the pioneering daily walking tour in Kinsale, it has been catego rated 'Kinsale's single best attraction' in Rick Steves' Ireland Guide and lau Frommers for its 'local knowledge second to none'! **Dermot Ryan's Kinsale Heritage Town Walks**, rated as the Top Attract Tripadvisor, Best Guide in Ireland on Irish Independent and "The ideal see Kinsale and learn its history" by the Irish Times, uses a unique blend photographs and maps to show the heritage of this special town. Daily fr Tourist Office, 10.30am & 3pm (by appointment), lasting an Irish hour, Hai or Snow! Adults, €5, Children free, special group rates. www.kinsaleherita For an alternative walk around the town check out the **Kinsale Ghost** Sundays to Fridays throughout the summer at 9pm from the Tap Tavern Bar your tour guide, will charm and delight you with his stories and knowledge the French Prison, The Curse of St. Multose, Body Snatchers, Smugglers The Battle of Kinsale 1601 and the legend of The White Lady. If you are you might meet some locals like good old Seáno Barry along the way. Fo information call 087 9480910. **For detailed walking routes, see back cover of this map.**

999 021-477 1-4772553 / 021-4772 1-4772253 / 021-4772 Jam, 8.50ar 5.50pm, 6. erstick, Belg n.net 021-477 021-477 087-250 086-826 021-477 087-948 087-876 087-393 087-174 087-174 086-853 021-477 087-224 . 021-477 . 021-477 021-477 021-47 021-47 KINSALE - INFORMATION & ACTIVITIES 4.50pm, 2.50pm, Book your space now for 2017/18 wour local MAP - FIRST COMF FIRST SERVED 3.50pm, Cork Airp Pier Rd Advisor Space Adving the Summer season. Email: kinsale Deen Oct-Mar, Daily 10am to 5pm. Last adm 4.15pm Dpen Mar-Oct, Daily 10am 6pm. Last adm 5.15pm. Deen from Eastle & International Museum of Wine Digity 10am to 6pm, last adm 5.15pm. Courthouse & Kinsale Regional Museum, Dpen St. Patrick's Day 10am-4pm. Dpen from Tuesday 5th April, Tuesday to Saturday 10 t. Mutose Church - Apply within for details & times. **day to Sat** م, 1.50pr م day Masses at 8.30am & 11am, b Monday to Filday 7.30am & 10 **ish (Roman Catholic)** sses Sunday 10am & 12 noon, S, allose Church (Church of Ire service 8am & 11.30am... odist Church an Cath ian Centre . ish Tackle & SERVICES JTDOOR ACTIVITIES to Kin 11.50 of Rd ting in Kinsal to Kent Statio HURCHES: CTIVITIES: ISTORICAL: Ř BUS ROUTE 226 Kent Train Station **ERGENCY**







- A WALKING GUIDE - Approximate return distances from Tourist Office marked *i* For a detailed guide, see the publication "*Highways & Byways of Kinsale*" and "*A History of Kinsale*" by John Thuillier. Town tours start from the Tourist Office daily.

migration in the centuries of Empire. documents in which townspeople are reprimanded for minor many empty chairs in Irish homes as a result of famine and Old Head of Kinsale. This report, together with fascinating and the treasures of its ageless Gaelic civilisation and for the it stands where Ireland lost control of its destiny, its heroes The empty chair is a universal symbol of loss, at Millwater

9/11 Garden of Remembrance:

Judge on her land at Ringfinnan. York. A tree was planted for each of the 343 firemen and Fr. Judge, a personal friend of hers during her 30+ years in New September 11th 2001 along with their chaplain, Fr. Michael wanted to provide a memorial to the firemen who perished on his death into the care of the Bishop of Cork and 👘 was the idea of the late Kathleen Cait Murphy. Ms. Murphy Built in 1782 by Sir Robert Southwell, given after 🚽 Located at Ringfinnan, Kinsale, the Garden of Remembrance

The Old Head of Kinsale:

Old Head Lighthouse. view to the south overlooks the Golf Links and the magnificent Tower which stands on the highest point of the peninsula. The from the parapet walk at the top of the newly restored Signal panoramic views in all directions can now be fully appreciated many spectacular formations by millennia of storms. The Long popular for its scenic splendour, has been battered into

1804. They were built by the British military in response to the Towers built along the coast from Malin Head to Dublin in Wild Atlantic Way. The Signal Tower is one of the 81 such The first Signature Discovery Point at the southern end of the Old Head Signal Tower Heritage Centre : **\museuM sinstani**

Dublin it is claimed. the shortest possible time - less than 2 hours from Bantry to could be set up to pass the vital message to Dublin Castle in so that signals based on Flags and Balls and an agreed code door'. Each Tower can be seen from the two on either side threat of Napoleonic invasion of England through the 'back

Instania Monument the Old Head the nearest point of land to the wreck site. about 20 Km due south of the Old Head Lighthouse, making sunk on May 7th 1915. The wreck lies in 90 metres of water The Cunard Luxury liner, the Lusitania, was torpedoed and

уеат айет уеат.

is held at the monument Lusitania tragedy. Each year on May 7th a commemoration here 20 years ago to commemorate the victims of the Lusitania monument. This beautiful sculpture was placed proceed along the path directly into the grounds of the walk to the nearby WAW signpost and photo point and You can now park in the grounds of the Signal Tower and

surrounding area that will make you want to come back We hope you'll have the sort of holiday in Kinsale and watersports activities are now available at Garrettstown memories of carefree days and glorious sunshine. Many chair at Millwater. Executed by the well-known the long beautiful stretches of sand and sea with associated the foot of the Old Head peninsula, bring to mind for man The Blue Flag beaches of Garrettstown and Garrylucas, at

who joined the chieftains at Kinsale on that Ireland to acknowledge the participation of those of stones brought from the four Provinces of Cork sculptor, Ken Thompson, it is composed of Cork County and Kinsale erected an Irish Chieftains On the 400th anniversary of the Battle of Kinsale, the councils

of England. In 1601 the fort was occupied by the Spanish, and

James II when he landed here in his efforts to regain the throne

The first Star Fort built to protect the town was named after

around the well in a clockwise direction, called a pattern or

and re-dedicated by the local clergy. The practice of walking

close to 100 years until local volunteers set about restoring

of Charles Fort, is Trinity Well. The well was derelict for

Situated at Fort Hill, about two hundred yards northeast

7 days June to September, open weekends Easter to June and

to visitors as well as delightful Tea Rooms (Tea Rooms open

Today there are Exhibition Centres and guided tours available

garrison of the fort and their families. It was in use up to 1922.

Within its walls was all the accommodation needed for the

bastions overlooking the harbour, and three looking inland

was begun in 1678 still remains. The fort has two enormous

Star Fort, ie. star-shaped. Much of the construction which

and is one of the finest surviving examples of a 17th Century

on the road beyond Summer Cove. It is open all year round

Perhaps the best known attraction in the area, can be found

Easter Sunday 2016, the memorial is located at the Town Park.

who participated in the War of Independence. Unveiled on

commemorate the men and women of Kinsale and District

Kinsale History Society has commissioned a memorial to

Southwell Gift Almshouses:

for the inquest into the loss of the liner Lusitania off the

Upstairs, the interesting panelled courtroom was the setting

it. On May 26th 2013 (Trinity Sunday) the well was bless

·veb suoins day.

ames Fort:

Trinity Well:

Charles Fort:

1916 Memorial:

pis successors.

moor sint ni be read in this room


October).


bounds, was re-established.

The Stone of Destiny:














see interesting items from a bygone added in 1706. It now houses Kinsale was built in 1600 and the frontage was Otherwise known as The Market House,

The Courthouse:

age: artifacts from all sorts of different trades including Regional Museum where you can

a blacksmith's forge, authentic parts from ancient ships,

Kinsale used this bowling green.


famous people who passed through

which could be used for sport. Many

there were few places within the walls

Of great value to the town, for originally

by the Gifthouses which was open up to half a century ago. costumes, lace and needlework from the Convent School





WILD ATLANTIC WAY

depicting steel and running water was commissioned in 1986. memorial to people who lost their lives at sea, and a sculpture catch at the end of Pier Rd. On Pier Rd stands a simple making), net repairing, and sail making. Boats still land their the town with all the necessary trades of coopering (barrelbeen a common sight, bringing mackerel and herring to in Kinsale Harbour, hundreds of fishing boats would have fishing for centuries. Where we now can see leisure craft for it has been a centre of population, commerce, trade and amongst Ireland's most historic and attractive locations Atlantic coastline. The town can easily claim its place Wild Atlantic Way, a 2,500km touring route of magnificent KINSALE marks the starting point of the

which guarded it still remain: Shippool Castle, two miles This waterway needed defences, and two of the many castles the surrounding countryside by means of the River Bandon. produce and fuel turf could be brought into Kinsale from the Continent. At the same time, supplies of agricultural as the first port of call for shipping from America and from wine and in salt. Kinsale was already becoming established "one of the most significant harbours in Europe", trading in a thriving town and port, and in 1666 it was described as from Edward III of England in 1334, Kinsale was already Anglo-Normans. By the time it received its first charter founded as the town of Kinsale in the 12th Century by the The earliest records show that a small walled area was

'səuniuə: Fort, Kinsale continued to prosper through the 18th and 19th A significant port and town, with garrison based at Charles attacks from its seaward side: James Fort and Charles Fort. to this day as witness to the need to protect Kinsale from upriver from the village. Two major fortifications also remain in the estuary, and Downdaniel Castle, a mile and a half south of the village of Innishannon overlooking a bend

foot. Guided town tours start from the Tourist Office daily. which can easily be seen as you tour the narrow streets on houses. Kinsale boasts many interesting and historic buildings influence can be seen in the magnificent Georgian style town Fort and Charles Fort on the sites of earlier castles. The English to fortify Kinsale against future attacks by constructing James The 1601, etc. The rebellion quashed, the English continued reflected in business names around the town: The Spaniard, up-country. References to Kinsale's most famous battle are a safe passage back to Spain; O'Donnell and O'Neill returned better organised English. The Spanish were given ships and for the alliance, who sustained heavy losses compared to the challenge the power of the English. The battle went badly the Irish under the leadership of O'Donnell and O'Neill to

KINSALE

HOSPITALITY, ACTIVITIES & GOOD FOOD

VLAPS 2016-2017

Built in 1190 and dedicated to the St. Multose Church:

was here that Prince Rupert proclaimed t 🕷 👬 6th century church of the same name. It probably built on the site of an earlier patron saint of Kinsale, the church was

Charles II as King of England when the news of the death of

Charles I was received. It is one of the oldest Protestant Churches

in Ireland, the town stocks are amongst the interesting features.

Desmond Castle:

was used to house French captives, and siege of 1601. In the 18th Century, it an arms store by the Spanish during the residence, Desmond Castle was used as for wines, wood and tobacco, also a The 16th century customs house

Independence. It is now also the International Museum o later to house prisoners taken during the American War of

The Green: Wine, depicting the influence of the Irish on the Wine trade TINY

